Appendix B Mineral Orders

This appendix contains the mineral orders implemented by this plan —— Mineral Order #603A2 (page B-2), and Mineral Closing Order #710 (page B-6). On page B-14 is a map showing lands closed to mineral entry by Mineral Closing Order #593, including amendments #593A1 and #593A2.

STATE OF ALASKA DEPARTMENT OF NATURAL RESOURCES DIVISION OF LAND

MINERAL ORDER 603A2

Closing Lands to Mineral Entry *** Opening Lands to Mineral Entry				
Name GLACIER/WINNER CREEK DRAINAGE				
This mineral order is based upon the attached Commissioner's Finding and the written documentation contained in:				
Area Plan:	Dated	_		
Management Plan: TURNAGAIN ARM	_ Dated 10/28/94	<u>·</u>		
Site Specific Plan:	Dated			
Other:	Dated			
		<u>Acreage</u> 1,060.00		
This order is subject to valid existing rights and issued under the authority granted by AS 38.05.185 - 38.05.275 to the Department of Natural Resources. The above described lands are hereby *** closed *** opened to entry under the locatable mineral and mining laws of the State of Alaska. *** See Attachment A.				
ur: Director Division of Land	<u>/ ୦ / </u>			
Director	Date			
oved: Commissioner	Effective Date			
	This mineral order is based upon the attache written documentation contained in: Area Plan: Management Plan: TURNAGAIN ARM Site Specific Plan: Other: File Number ADL 226089 Legal Description (See Attachment) This order is subject to valid existing right granted by AS 38.05.185 - 38.05.275 Resources. The above described lands are to entry under the locatable mineral and means to entry under	Name GLACIER/WINNER CREEK DRAINAGE This mineral order is based upon the attached Commissioner's F written documentation contained in: Area Plan: Dated Dated 10/28/94 Management Plan: TURNAGAIN ARM Dated 10/28/94 Site Specific Plan: Dated Date Other: Dated Date Date Division of Land Date Date Division of Mining Water Management Date Date Date Division of Mining Water Management Date Date Date Date Date Date Date Dat		

FINDING OF THE COMMISSIONER MINERAL OPENING ORDER 603, AMENDMENT NO. 2 AS 38.05.185(a)

On April 17, 1991, Mineral Closing Order (MCO) No. 593, closed approximately 8,000 acres in the Glacier/Winner Creek drainage in the Girdwood area to new mineral entry in conjunction with future recreation/tourist development focused upon a ski area and resort. MCO 593 has an expiration date of ten years from the date that the State of Alaska receives conveyance of the land from the Bureau of Land Management by tentative approval or patent, whichever comes first. It will expire on that date if within the ten-year period, a lease has not been issued by the state for the development of a ski resort. Mineral Opening Order No. 603, which was executed concurrently with MCO 593, is to open the same land to new mineral entry on the exact date that MCO 593 expires.

A land lease has been issued to Alyeska Resort encompassing approximately 1,180 acres in the southern portion of the area included within Mineral Closing Order 593/Opening Order 603. The leased area represents the most significantly occupied surface uses and presents the most potential for conflicts between the surface users and potential subsurface users. This amendment assures that the land within the leased area remains closed to new mineral entry.

It is my finding that the best interest of the state and that of the lessee are best served by having the land within the Alyeska Resort Lease (ADL 226089), as described in Mineral Opening Order No. 603, Amendment No. 2, remain closed to entry under the locatable mineral and mining laws of the State of Alaska: Mineral Opening Order No. 603, Amendment No. 2.

Noah, Commissioner

partment of Natural Resources

MINERAL OPENING ORDER NO. 603 AMENDMENT NO. 2

ATTACHMENT A

Mineral Opening Order (MOO) No. 603, Amendment No. 2, excludes a portion of the approximately 8,000 acres within MOO 603, executed on April 17, 1991. MOO 603 provides for opening to new mineral entry all of the same land closed under Mineral Closing Order (MCO) No. 593 on the date that MCO 593 expires. Expiration of MCO 593 would occur if within the ten-year period after the State of Alaska receives conveyance of the land by tentative approval or patent, a lease has not been issued by the state for the development of a ski resort.

A land lease for approximately 1,180 acres has been issued to Alyeska Resort (ADL 226089). This represents a relatively small portion of the total area included within Mineral Closing Order 593/Opening Order 603. To assure that land within the land lease is not opened to mineral entry, Mineral Opening Order 603, Amendment No. 2, excludes those lands from Mineral Opening Order No. 603. The leased area represents what is considered to be the most significantly occupied by surface uses. Potential conflicts between the surface users and potential subsurface users could result in serious conflicts.

LEGAL DESCRIPTION:

SEWARD MERIDIAN

Township 10 North, Range 2 East

Section 09: E½SE¼, E½SE¼NE¼ within the Chugach National Forest

Section 10: SW¼NW¼, S½SE¼NW¼, NW¼SE¼NW¼,

\$\\\/\NE\\\/\SE\\/\NW\\\/\, \$W\\\/\NE\\\/\, \$W\\\/\, W\\\/\SE\\/\,

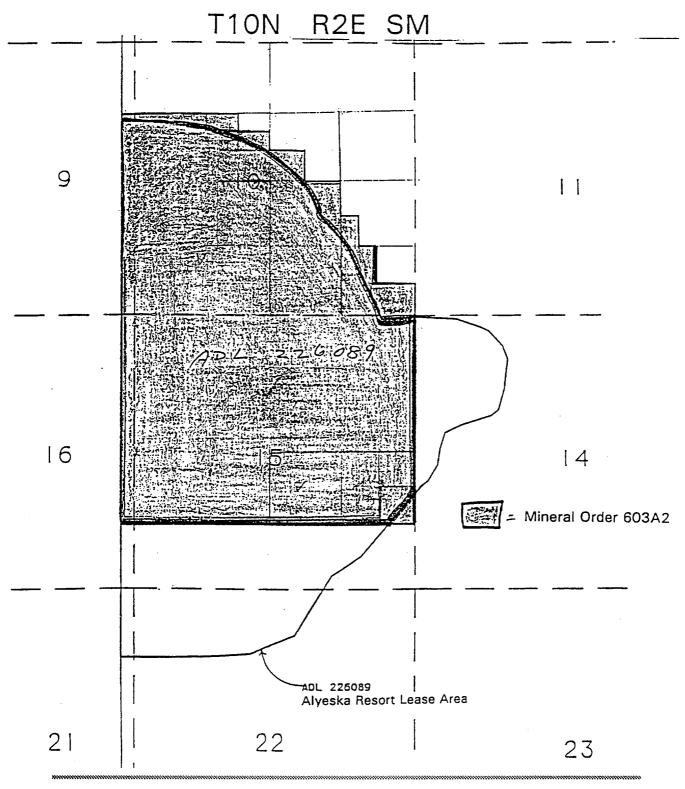
W1/2SE1/4SE1/4, SE1/4SE1/4, W1/2SW1/4NE1/4SE1/4

Section 15: N¹/₂, N¹/₂S¹/₂

Section 16: E½NE¼, NE¼SE¼ within the Chugach National Forest

Totaling approximately 1,060 acres

Attachment A Mineral Order 603A2



STATE OF ALASKA DEPARTMENT OF NATURAL RESOURCES DIVISION OF LAND

MINERAL ORDER 710

***	Closing Lands to Minera	il Entry Ope	ning Lands to Miner	al Entry	
l.	Name TURNAGAIN ARM SMALL PARCELS				
11.	This mineral order is based upon the attached Commissioner's Finding and the written documentation contained in:				
	Area Plan:		Dated	~ 	
	Management Plan: TUF	RNAGAIN ARM	Dated <u>/0/28/94</u>	<u></u>	
	Site Specific Plan:		Dated		
	Other:		Dated		
III.	File Number	Legal Description (See Attachment		<u>Acreage</u> 433.00	
IV. Concu	Director Division of Land Or: Director Division of Mining	185 - 38.05.275 lescribed lands are e mineral and mini	to the Departme hereby $***$ closed ng laws of the State $\sqrt{28/94}$ Date	nt of Natural opened to	

FINDING OF THE COMMISSIONER MINERAL CLOSING ORDER NO. 710 AS 38.05.185(a)

The Turnagain Arm Management Plan (TAMP), developed in accordance with AS 38.04.065, identifies six parcels of land to be closed to new mineral entry. They are located in proximity to McHugh, Rainbow, and Bird Creeks and the Seward Highway. The parcels are all recommended to be legislatively added to Chugach State Park. They are presently managed by the Division of Parks & Outdoor Recreation (DPOR) under administrative actions, and are either adjacent to, or surrounded by the Chugach State Park.

Mineral location and mining is considered to be incompatible with the significant surface uses of the subject parcels. Any mining activity on the parcels would have a detrimental impact on the recreational and scenic values that make them valuable additions to the Chugach State Park. The Division of Land is committed to take all reasonable actions necessary to preclude the creation of any new third-party interests in the parcels, including mining claims and leasehold locations. Closing the land to mineral entry will prevent possible conflicts between the surface and potential subsurface users and will avoid the creation of encumbrances by third-party interests.

This mineral closing action has been public noticed through the TAMP planning process.

It is my finding that the best interest of the state is served by closing the land described in Mineral Closing Order No. 710 to entry under the locatable mineral and mining laws of the State of Alaska: Mineral Closing Order No. 710.

Harry A. Noah, Commissioner

Department of Natural Resources

MINERAL CLOSING ORDER NO. 710 ATTACHMENT A LEGAL DESCRIPTION

SEWARD MERIDIAN

Township 10 North, Range 1 West

Section 9: Lot 1 of USS 3680

Township 11 North, Range 2 West

Section 20: Lot 2 of USS 4909

Section 27: Parcel 2 of OSL 888

Parcel 3 of OSL 888

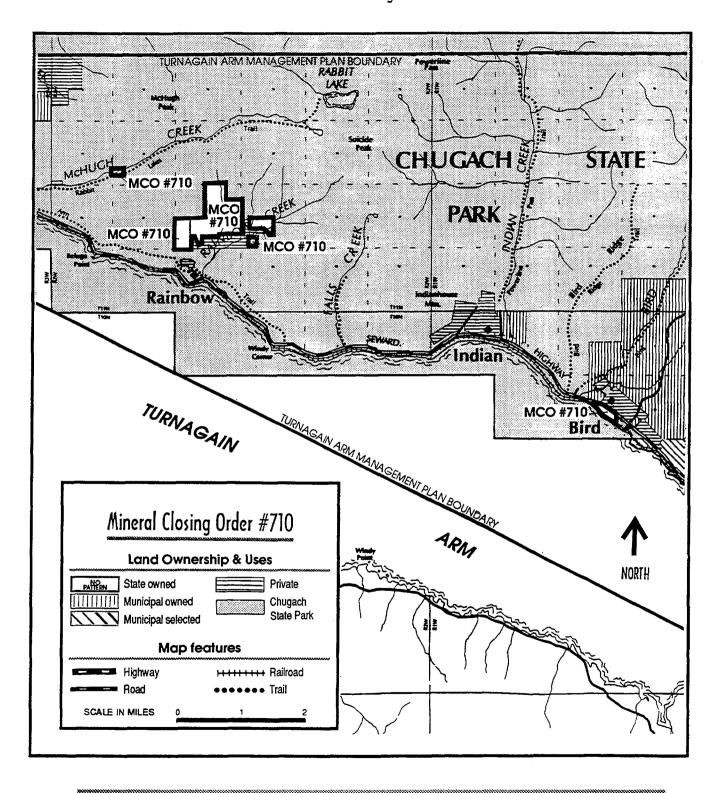
Section 28: Parcel 1 of OSL 888

OSL 886, W1/2SW1/4

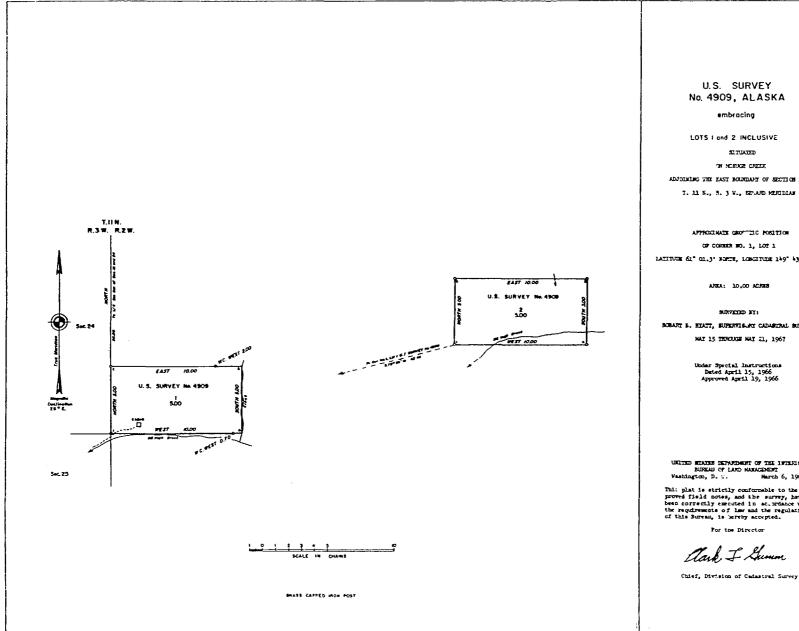
Totaling Approximately 433.00 acres

Mineral Closing Order #710

in West Turnagain Arm



Appendix B. Mineral Orders



LOTS I and 2 INCLUSIVE

ADJOINING THE EAST BOUNDARY OF SECTION 24,

T. 11 N., R. 3 V., SELARD MERIDIAN

APPROXIMATE OROTTO POSITION

LATITUDE 61" 01.3" NORTH, LONGITUDE 149" 43.1" WEST

BORARY S. BYATT, SUPERVISURY CADASTRAL SURVEYOR

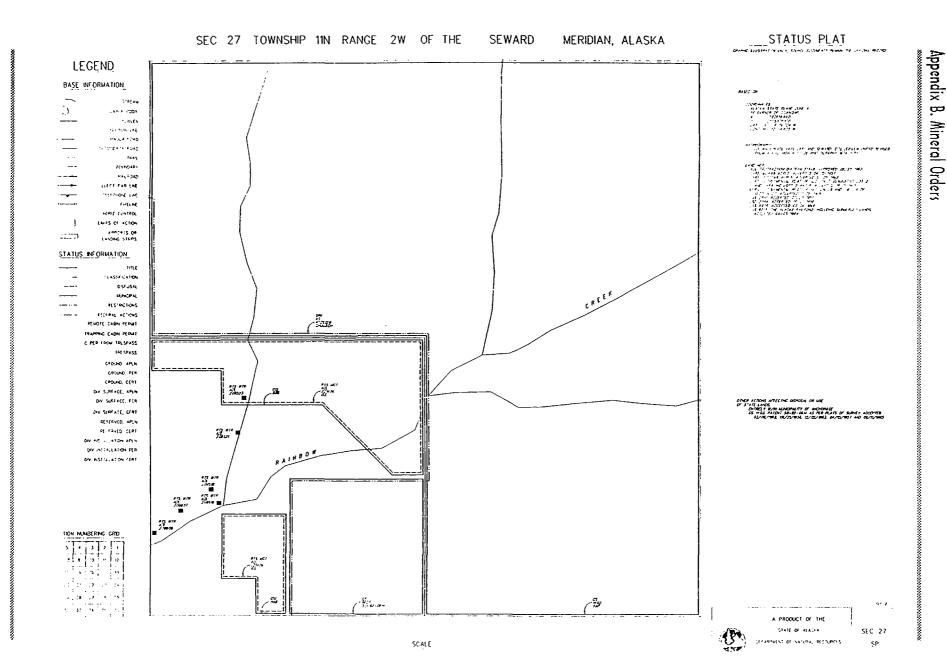
MAT 15 TERCUCE MAT 21, 1967

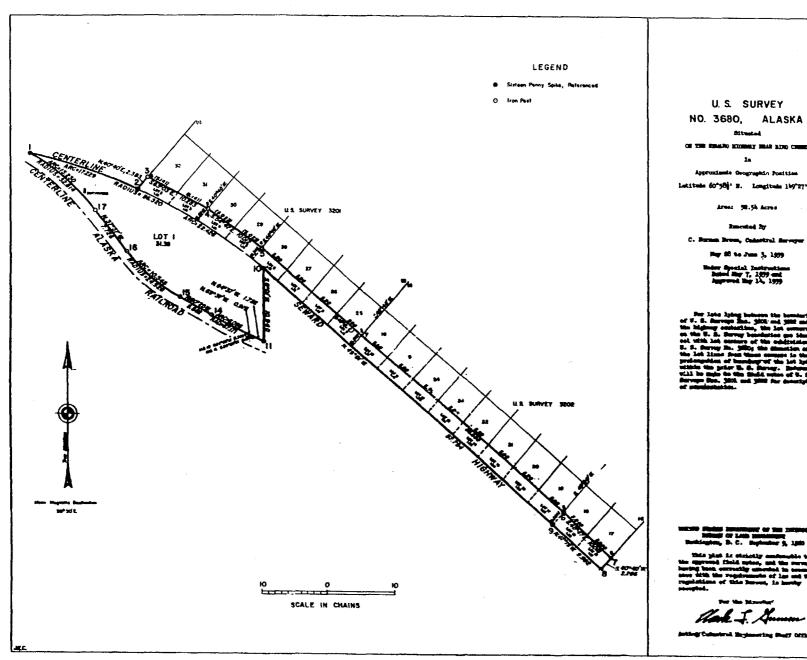
Under Special Instructions Dated April 15, 1966 Approved April 19, 1966

UCCIED STATES DEPARTMENT OF THE INTERIOR BUREAU OF LAND MANAGEMENT Vashington, D. U. Harch 6, 1969

Thi: plat is strictly conformable to the ap-proved field notes, and the survey, having been correctly executed in act redance with the requirements of law and the regulations of this Eureau, is hereby accepted.

Appendix B. Mineral Orders





Land Closed to Mineral Entry by Mineral Closing Order #593

